

# A38 Derby Junctions TR010022 8.2(h) Guide to the Application

Planning Act 2008

Rule 8 (1)(k)

Infrastructure Planning (Examination Procedure) Rules 2010

Volume 8

March 2020



#### Infrastructure Planning

#### Planning Act 2008

# The Infrastructure Planning (Examination Procedure) Rules 2010

# **A38 Derby Junctions**

Development Consent Order 202[]

Regulation Number	Rule 8 (1)(k)
Planning Inspectorate Scheme	TR010022
Reference	
Application Document Reference	TR010022/APP/8.2(h)
Author	A38 Derby Junctions Project Team,
	Highways England

Version	Date	Status of Version
9	26 March 2020	Deadline 9 submission



# 1 Introduction

### 1.1 Purpose of this document

- 1.1.1 The purpose of this document is to provide a guide to Highways England's A38 Derby Junctions Development Consent Order (DCO) application pursuant to the Planning Act 2008. The original application was submitted to the Planning Inspectorate on 23 April 2019 and accepted for examination on 21 May 2019.
- 1.1.2 Since submission, several of the original documents have been revised. This guide charts the submission of these documents to the Planning Inspectorate and also identifies any new documents provided, along with tracking any subsequent revision to those documents. This is a live document and will be updated throughout the examination period and submitted, when updated, for each deadline.

#### 1.2 Structure of this document

1.2.1 This document comprises two chapters, as follows:

**Chapter 1: Introduction** 

**Chapter 2: Document Tracker** 



# 2 Document Tracker

#### 2.1 Master document list

2.1.1 This section presents the master document list, which provides a list of all documents submitted to date, indicating either the latest revision (if applicable) or when a new document was submitted. The documents are grouped by volume, as shown in Table 1.

Table 1 Volumes of Documents

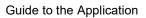
Volume	Content
Application information	The completed application form and an introduction to the Scheme as required by the Inspectorate, along with the covering letter and s55 checklist.
2. Plans, Drawings and Sections	Plans that illustrate the location of the Scheme, the proposed works, and provide local geographical information.
Draft Development Consent Order	The legal powers that Highways England is seeking to enable it to build, operate and maintain the Scheme, together with separate documents explaining the provisions of the Order.
4. Compulsory Acquisition Information	Evidence of why Highways England requires legal powers to compulsorily acquire land, how the Scheme will be funded and details of the land interests that are required for the construction and use of the Scheme.
5. Consultation Report	Details of the pre-application consultation that Highways England has undertaken on the Scheme and how consultation feedback has been considered.
6. Environmental Statement	An assessment of the likely significant effects (both positive and negative) of the Scheme on the environment and a description of mitigation measures proposed to mitigate any significant environmental impacts.
7. Other Documents	Additional documents that support the DCO application; these are not legally required but provide useful information such as the Planning Statement and the Transport Assessment.
8. Examination Documents	New documents submitted to the Planning Inspectorate, including Statements of Common Ground (SoCGs).

2.1.2 Table 2 is the master document list. Documents with grey text have been superseded. Numbers in parentheses refer to the revision number of the relevant document. Red text denotes that the document has been revised at **Deadline 5**. Documents with grey background will be produced but have not been submitted at Deadline 5.



Table 2 Master Document List

Document/Volume Reference	Document Title	Version	Submission/ Published Date	
Volume 1 – Application Form				
1.1	Introduction to the application	Latest	23 April 2019	
1.2	Covering Letter	Latest	23 April 2019	
1.3	Application form	Latest	23 April 2019	
1.4	Electronic Index	Latest	23 April 2019	
Volume 2 – Plans, D	rawings and Sections			
2.1	Location Plan	Latest	23 April 2019	
2.2	Land plans	Superseded	23 April 2019	
2.2(a)	Land plans	Superseded	01 July 2019	
2.2(b)	Land plans	Superseded	19 November 2019	
2.2(c)	Land plans	Latest	26 March 2020	
2.3	Special Category Land Plans	Superseded	23 April 2019	
2.3(a)	Special Category Land Plans	Superseded	01 July 2019	
2.3(b)	Special Category Land Plans	Latest	19 November 2019	
2.4	Crown Land Plan	Superseded	23 April 2019	
2.4(a)	Crown Land Plan	Latest	19 November 2019	
2.5	Works Plans	Superseded	23 April 2019	
2.5(a)	Works Plans	Superseded	01 July 2019	
2.5(b)	Works Plans	Latest	19 November 2019	
2.6	General Arrangement Scheme Layout Plans	Superseded	23 April 2019	
2.6(a)	General Arrangement Scheme Layout Plans	Superseded	01 July 2019	
2.6(b)	General Arrangement Scheme Layout Plans	Latest	19 November 2019	
2.7	Streets Rights of Way and Access Plans	Superseded	23 April 2019	
2.7(a)	Streets Rights of Way and Access Plans	Superseded	03 February 2020	
2.7(b)	Streets Rights of Way and Access Plans	Latest	10 March 2020	
2.8	Traffic Regulations Measures Plans	Superseded	23 April 2019	
2.8(a)	Traffic Regulations Measures Plans	Latest	03 February 2020	





Document/Volume Reference	Document Title	Version	Submission/ Published Date
2.9	Classification of Roads Plans	Superseded	23 April 2019
2.9(a)	Classification of Roads Plans	Latest	19 December 2019
2.10	Engineering Section Drawings	Latest	23 April 2019
2.11	Drainage Outfall Drawings	Latest	23 April 2019
Volume 3 – Draft De	velopment Consent Order		_
3.1	Draft Development Consent Order	Superseded	23 April 2019
3.1(a)	Draft Development Consent Order	Superseded	05 November 2019
3.1(b)	Draft Development Consent Order	Superseded	19 November 2019
3.1(c)	Draft Development Consent Order	Superseded	19 December 2019
3.1(d)	Draft Development Consent Order	Superseded	03 February 2020
3.1(e)	Draft Development Consent Order	Superseded	03 March 2020
3.1(f)	Draft Development Consent Order	Latest	26 March 2020
3.2	Explanatory Memorandum	Superseded	23 April 2019
3.2(a)	Explanatory Memorandum	Latest	03 March 2020
3.3	Consents and Agreements Position Statement	Superseded	23 April 2019
3.3 (a)	Consents and Agreements Position Statement	Latest	10 February 2020
Volume 4 – Compul	sory Acquisition Information		
4.1	Statement of Reasons	Superseded	23 April 2019
4.1(a)	Statement of Reasons	Superseded	03 February 2020
4.1(b)	Statement of Reasons	Latest	26 March 2020
4.2	Funding Statement	Superseded	23 April 2019
4.2(a)	Funding Statement	Superseded	01 July 2019
4.2(b)	Funding Statement	Latest	03 March 2020
4.3	Book of Reference	Superseded	23 April 2019
4.3(a)	Book of Reference	Superseded	01 July 2019
4.3(b)	Book of Reference	Superseded	03 February 2020



Document/Volume Reference	Document Title	Version	Submission/ Published Date
4.3(c)	Book of Reference	Latest	26 March 2020
Volume 5 – Consulta	ation Report		
5.1	Consultation Report	Latest	23 April 2019
5.2	Consultation Report Annex A	Latest	23 April 2019
5.2	Consultation Report Annex B	Latest	23 April 2019
5.2	Consultation Report Annex C	Latest	23 April 2019
5.2	Consultation Report Annex D	Latest	23 April 2019
5.2	Consultation Report Annex E	Latest	23 April 2019
5.2	Consultation Report Annex F	Latest	23 April 2019
5.2	Consultation Report Annex G	Latest	23 April 2019
5.2	Consultation Report Annex H	Latest	23 April 2019
5.2	Consultation Report Annex I	Latest	23 April 2019
5.2	Consultation Report Annex J	Latest	23 April 2019
5.2	Consultation Report Annex K	Latest	23 April 2019
5.2	Consultation Report Annex L	Latest	23 April 2019
5.2	Consultation Report Annex M	Latest	23 April 2019
5.2	Consultation Report Annex N	Latest	23 April 2019
5.2	Consultation Report Annex O	Latest	23 April 2019
Volume 6 – Environi	mental Statement		
6.1	Environmental Statement Chapter 1 - Introduction	Latest	23 April 2019
6.1	Environmental Statement Chapter 2 - The Scheme	Latest	23 April 2019
6.1	Environmental Statement Chapter 3 - Scheme History and Assessment of Alternatives	Latest	23 April 2019
6.1	Environmental Statement Chapter 4 - EIA Methodology	Latest	23 April 2019
6.1	Environmental Statement Chapter 5 - Air Quality	Latest	23 April 2019
6.1	Environmental Statement Chapter 6 - Cultural Heritage	Latest	23 April 2019
6.1	Environmental Statement Chapter 7 - Landscape and Visual Impact Assessment	Latest	23 April 2019
6.1	Environmental Statement Chapter 8 - Biodiversity	Superseded	23 April 2019
6.1	Environmental Statement Chapter 8(a) - Biodiversity	Latest	26 March 2020
6.1	Environmental Statement Chapter 9 - Noise and Vibration	Latest	23 April 2019



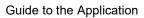
Document/Volume Reference	Document Title	Version	Submission/ Published Date
6.1	Environmental Statement Chapter 10 - Geology and Soils	Latest	23 April 2019
6.1	Environmental Statement Chapter 11 - Material Assets and Waste	Latest	23 April 2019
6.1	Environmental Statement Chapter 12 - People and Communities	Superseded	23 April 2019
6.1	Environmental Statement Chapter 12(a) - People and Communities	Latest	26 March 2020
6.1	Environmental Statement Chapter 13 - Road Drainage and the Water Environment	Latest	23 April 2019
6.1	Environmental Statement Chapter 14 - Climate	Latest	23 April 2019
6.1	Environmental Statement Chapter 15 - Assessment of Cumulative Effects	Latest	23 April 2019
6.1	Environmental Statement Chapter 16 - Summary of Residual Effects	Latest	23 April 2019
6.1	Environmental Statement Chapter 17 - Abbreviations and Glossary	Latest	23 April 2019
6.2	Environmental Statement Figure 2.1: Kingsway Junction - Existing Arrangement	Latest	23 April 2019
6.2	Environmental Statement Figure 2.2: Markeaton Junction - Existing Arrangement	Latest	23 April 2019
6.2	Environmental Statement Figure 2.3: Little Eaton Junction - Existing Arrangement	Latest	23 April 2019
6.2	Environmental Statement Figure 2.4A: Kingsway and Markeaton Junctions - Land take	Latest	23 April 2019
6.2	Environmental Statement Figure 2.4B: Little Eaton Junction - Land take	Latest	23 April 2019
6.2	Environmental Statement Figure 2.5: General Arrangements - Kingsway Junction	Latest	23 April 2019
6.2	Environmental Statement Figure 2.6: General Arrangements - Markeaton Junction	Latest	23 April 2019
6.2	Environmental Statement Figure 2.7: General Arrangements - Little Eaton Junction	Latest	23 April 2019
6.2	Environmental Statement Figure 2.8: Kingsway Junction - Public Open Space Losses	Latest	23 April 2019
6.2	Environmental Statement Figure 2.9: Markeaton Junction - Public Open Space Losses and Replacement	Latest	23 April 2019
6.2	Environmental Statement Figure 2.10: Little Eaton Junction - Floodplain Compensation Area	Latest	23 April 2019
6.2	Environmental Statement Figure 2.11A-C: Illustrative Construction Compounds, Delivery and Haul Routes	Latest	23 April 2019



Document/Volume Reference	Document Title	Version	Submission/ Published Date
6.2	Environmental Statement Figures 2.12A-H: Environmental Masterplans	Latest	23 April 2019
6.2	Environmental Statement Figure 3.1: Borrow Pit Sites Considered	Latest	23 April 2019
6.2	Environmental Statement Figure 3.2: Flood Storage and Compensation Areas - Alternatives Investigated	Latest	23 April 2019
6.2	Environmental Statement Figure 5.1A/B: Areas Potentially Affected by Construction Phase Dust Impacts	Latest	23 April 2019
6.2	Environmental Statement Figure 5.2A-C: Study Area for Construction Phase Traffic Impacts	Latest	23 April 2019
6.2	Environmental Statement Figure 5.3A-C: Study Area for Operational Phase Traffic Impacts in the Opening Year	Latest	23 April 2019
6.2	Environmental Statement Figure 5.4: Air Quality Monitoring Locations and Air Quality Management Area	Latest	23 April 2019
6.2	Environmental Statement Figure 5.5A-F: Receptor Locations and NO2 Results for Operational Local Air Quality Assessment	Latest	23 April 2019
6.2	Environmental Statement Figure 6.1: Kingsway Junction - Location of Designated and Nondesignated Heritage Assets	Latest	23 April 2019
6.2	Environmental Statement Figure 6.2: Markeaton Junction - Location of Designated and Nondesignated Heritage Assets	Latest	23 April 2019
6.2	Environmental Statement Figure 6.3: Friar Gate Conservation Area - Location of Designated and Non-designated Heritage Assets	Latest	23 April 2019
6.2	Environmental Statement Figure 6.4: Kedleston Hall Park and Garden - Location of Designated and Non-designated Heritage Assets	Latest	23 April 2019
6.2	Environmental Statement Figure 6.5: Little Eaton Junction - Location of Designated and Nondesignated Heritage Assets	Latest	23 April 2019
6.2	Environmental Statement Figure 6.6: Little Eaton Junction - Location of Designated and Nondesignated Heritage Assets	Latest	23 April 2019
6.2	Environmental Statement Figure 6.7: Little Eaton Junction - LIDAR Data	Latest	23 April 2019
6.2	Environmental Statement Figure 6.8: Kingsway and Markeaton - Historic Landscape Character Areas	Latest	23 April 2019



Document/Volume Reference	Document Title	Version	Submission/ Published Date
6.2	Environmental Statement Figure 6.9: Little Eaton Junction - Historic Landscape Character Areas	Latest	23 April 2019
6.2	Environmental Statement Figure 7.1A: Kingsway and Markeaton Junctions - ZTV	Superseded	23 April 2019
6.2	Environmental Statement Figure 7.1A(a): Kingsway and Markeaton Junctions – ZTV	Latest	19 November 2019
6.2	Environmental Statement Figure 7.1B: Little Eaton Junction - ZTV	Latest	23 April 2019
6.2	Environmental Statement Figure 7.2: Pedestrian, Equestrian and Cyclist Routes	Latest	23 April 2019
6.2	Environmental Statement Figure 7.3A-B: Landscape Designation Areas	Latest	23 April 2019
6.2	Environmental Statement Figure 7.4: Local Character Areas (LCAs)	Latest	23 April 2019
6.2	Environmental Statement Figure 7.5: Representative Viewpoints 1 – 24	Superseded	23 April 2019
6.2	Environmental Statement Figure 7.5(a): Representative Viewpoints 1 – 24	Latest	26 March 2020
6.2	Environmental Statement Figure 7.6A-B: Retention of Existing Vegetation and Trees	Latest	23 April 2019
6.2	Environmental Statement Figure 7.7A-B: Habitat Retention Plan	Latest	23 April 2019
6.2	Environmental Statement Figure 7.8A-C: Landscape Design	Latest	23 April 2019
6.2	Environmental Statement Figure 8.1: Study Areas Kingsway and Markeaton Junctions	Latest	23 April 2019
6.2	Environmental Statement Figure 8.2: Study Areas Little Eaton Junction	Latest	23 April 2019
6.2	Environmental Statement Figure 8.3: Statutory Designated Sites within 2km of the Scheme	Latest	23 April 2019
6.2	Environmental Statement Figure 8.4: Non- Statutory Sites within 2km of the Scheme at Kingsway and Markeaton Junctions	Latest	23 April 2019
6.2	Environmental Statement Figure 8.5: Non- Statutory Sites within 2km of the Scheme at Little Eaton Junction	Latest	23 April 2019
6.2	Environmental Statement Figure 8.6: Phase 1 Habitat Survey Legend	Latest	23 April 2019
6.2	Environmental Statement Figure 8.7: Phase 1 Habitat Survey Map Kingsway and Markeaton Junctions	Latest	23 April 2019
6.2	Environmental Statement Figure 8.8: Phase 1 Habitat Survey Map Little Eaton Junction	Latest	23 April 2019





Document/Volume Reference	Document Title	Version	Submission/ Published Date
6.2	Environmental Statement Figure 8.9: Botanical Baseline Summary Map Kingsway and Markeaton Junctions	Latest	23 April 2019
6.2	Environmental Statement Figure 8.10: Botanical Baseline Summary Map Little Eaton Junction	Latest	23 April 2019
6.2	Environmental Statement Figure 8.11: Invasive Plant Species Summary Kingsway and Markeaton Junctions	Latest	23 April 2019
6.2	Environmental Statement Figure 8.12: Invasive Plant Species Summary Little Eaton Junction	Latest	23 April 2019
6.2	Environmental Statement Figure 8.13: Amphibian Baseline Summary Kingsway and Markeaton Junctions	Latest	23 April 2019
6.2	Environmental Statement Figure 8.14: Amphibian Baseline Summary Little Eaton Junction	Latest	23 April 2019
6.2	Environmental Statement Figure 8.15: Reptile Baseline Summary Kingsway and Markeaton Junctions	Latest	23 April 2019
6.2	Environmental Statement Figure 8.16: Reptile Baseline Summary Little Eaton Junction	Latest	23 April 2019
6.2	Environmental Statement Figure 8.17: Breeding Bird Baseline Summary Kingsway and Markeaton Junctions	Latest	23 April 2019
6.2	Environmental Statement Figure 8.18: Breeding Bird Baseline Summary Little Eaton Junction	Latest	23 April 2019
6.2	Environmental Statement Figure 8.19: CONFIDENTIAL Barn Owl Breeding Bird Baseline Summary Little Eaton Junction	Latest	23 April 2019
6.2	Environmental Statement Figure 8.20: Wintering Bird Baseline Summary Little Eaton Junction	Latest	23 April 2019
6.2	Environmental Statement Figure 8.21: Bat Baseline Summary Kingsway and Markeaton Junctions	Latest	23 April 2019
6.2	Environmental Statement Figure 8.22: Bat Baseline Summary Little Eaton Junction	Latest	23 April 2019
6.2	Environmental Statement Figure 8.23: CONFIDENTIAL Badger Baseline Summary Kingsway and Markeaton Junctions	Latest	23 April 2019
6.2	Environmental Statement Figure 8.24: CONFIDENTIAL Badger Baseline Summary Little Eaton Junction	Latest	23 April 2019
6.2	Environmental Statement Figure 8.25: Hedgehog Baseline Summary Markeaton Junction	Latest	23 April 2019



Document/Volume Reference	Document Title	Version	Submission/ Published Date
6.2	Environmental Statement Figure 8.26: Water Vole Baseline Summary Kingsway and Markeaton Junctions	Latest	23 April 2019
6.2	Environmental Statement Figure 8.27: Water Vole Baseline Summary Little Eaton Junction	Latest	23 April 2019
6.2	Environmental Statement Figure 8.28: Otter Baseline Summary Kingsway and Markeaton Junctions	Latest	23 April 2019
6.2	Environmental Statement Figure 8.29: Otter Baseline Summary Little Eaton Junction	Latest	23 April 2019
6.2	Environmental Statement Figure 8.30: White- Clawed Crayfish Baseline Summary Kingsway and Markeaton Junctions	Latest	23 April 2019
6.2	Environmental Statement Figure 8.31: White- Clawed Crayfish Baseline Summary Little Eaton Junction	Latest	23 April 2019
6.2	Environmental Statement Figure 8.32: Terrestrial Invertebrate Baseline Summary Kingsway and Markeaton Junctions	Latest	23 April 2019
6.2	Environmental Statement Figure 8.33: Terrestrial Invertebrate Baseline Summary Little Eaton Junction	Latest	23 April 2019
6.2	Environmental Statement Figure 8.34: Aquatic Invertebrate Baseline Summary Kingsway and Markeaton Junctions	Latest	23 April 2019
6.2	Environmental Statement Figure 8.35: Aquatic Invertebrate Baseline Summary Little Eaton Junction	Latest	23 April 2019
6.2	Environmental Statement Figure 8.36: Fish Baseline Summary Little Eaton Junction	Latest	23 April 2019
6.2	Environmental Statement Figure 9.1A: Kingsway and Markeaton Junctions - Noise Location Plan (South)	Latest	23 April 2019
6.2	Environmental Statement Figure 9.1B: Little Eaton Junction - Noise Location Plan (North)	Latest	23 April 2019
6.2	Environmental Statement Figure 9.2: Noise Affected Routes	Latest	23 April 2019
6.2	Environmental Statement Figure 9.3A: Kingsway and Markeaton Junctions - Do-Minimum Long Term Change (2024DM to 2039DM) (South)	Latest	23 April 2019
6.2	Environmental Statement Figure 9.3B: Little Eaton Junction - Do-Minimum Long Term Change (2024DM to 2039DM) (North)	Latest	23 April 2019



Document/Volume Reference	Document Title	Version	Submission/ Published Date
6.2	Environmental Statement Figure 9.4A: Kingsway and Markeaton Junctions - Do-Something Short term Change (2024DM to 2024DS) (South)	Latest	23 April 2019
6.2	Environmental Statement Figure 9.4B: Little Eaton Junction - Do-Something Short term Change (2024DM to 2024DS) (North)	Latest	23 April 2019
6.2	Environmental Statement Figure 9.5A: Kingsway and Markeaton Junctions - Do-Something Long term Change (2024DM to 2039DS) (South)	Latest	23 April 2019
6.2	Environmental Statement Figure 9.5B: Little Eaton Junction - Do-Something Long term Change (2024DM to 2039DS) (North)	Latest	23 April 2019
6.2	Environmental Statement Figure 10.1: Kingsway Junction - Geology and Soils Study Area and Features	Latest	23 April 2019
6.2	Environmental Statement Figure 10.2: Markeaton Junction - Geology and Soils Study Area and Features	Latest	23 April 2019
6.2	Environmental Statement Figure 10.3: Little Eaton Junction - Geology and Soils Study Area and Features	Latest	23 April 2019
6.2	Environmental Statement Figure 10.4: Little Eaton Junction - Agricultural Soil Quality	Latest	23 April 2019
6.2	Environmental Statement Figure 10.5: Little Eaton Junction - Agricultural Land Holdings Affected by the Scheme	Latest	23 April 2019
6.2	Environmental Statement Figure 12.1A: Kingsway Junction - People and Communities Study Area and Associated Features	Latest	23 April 2019
6.2	Environmental Statement Figure 12.1B: Markeaton Junction - People and Communities Study Area and Associated Features	Latest	23 April 2019
6.2	Environmental Statement Figure 12.1C: Little Eaton Junction - People and Communities Study Area and Associated Features	Latest	23 April 2019
6.2	Environmental Statement Figure 12.1D: Little Eaton Junction - People and Communities Study Area and Associated Features	Latest	23 April 2019
6.2	Environmental Statement Figure 12.2: Human Health Study Area	Latest	23 April 2019
6.2	Environmental Statement Figure 12.3A: Kingsway junction – Facilities for Pedestrians and Cyclists Included in Scheme	Latest	23 April 2019



Document/Volume Reference	Document Title	Version	Submission/ Published Date
6.2	Environmental Statement Figure 12.3B: Markeaton junction – Facilities for Pedestrians and Cyclists Included in Scheme	Latest	23 April 2019
6.2	Environmental Statement Figure 12.3C: Little Eaton junction – Facilities for Pedestrians and Cyclists Included in Scheme	Latest	23 April 2019
6.2	Environmental Statement Figure 13.1: Kingsway Junction - Surface Water Features	Latest	23 April 2019
6.2	Environmental Statement Figure 13.2: Markeaton Junction - Surface Water Features	Latest	23 April 2019
6.2	Environmental Statement Figure 13.3: Little Eaton Junction - Surface Water Features	Latest	23 April 2019
6.2	Environmental Statement Figure 13.4: Relevant Water Bodies within the Humber River Basin District	Latest	23 April 2019
6.2	Environmental Statement Figure 13.5: Kingsway and Markeaton Junctions - Groundwater Vulnerability	Latest	23 April 2019
6.2	Environmental Statement Figure 13.6: Little Eaton Junction - Groundwater Vulnerability	Latest	23 April 2019
6.2	Environmental Statement Figure 15.1: Cumulative Impact Assessment - Long List	Latest	23 April 2019
6.2	Environmental Statement Figure 15.2: Cumulative Impact Assessment - Short List	Latest	23 April 2019
6.3	Environmental Statement Appendix 1.1: Details of technical staff qualifications and experience	Latest	23 April 2019
6.3	Environmental Statement Appendix 2.1: Outline Environmental Management Plan (OEMP)	Superseded by doc 6.12	23 April 2019
6.3	Environmental Statement Appendix 2.2: Environmental Mitigation Schedule	Latest	23 April 2019
6.3	Environmental Statement Appendix 2.3: Traffic Management Plan (TMP)	Latest	23 April 2019
6.3	Environmental Statement Appendix 3.1: Highways England (2016) Alternative Options Assessment – Kingsway, Report Number: 47071319-URS-06-RP-RD-014-3F	Latest	23 April 2019
6.3	Environmental Statement Appendix 3.2: Highways England (2016) Options Assessment – Little Eaton, Report Number: 47071319-URS-06-RP-RD-013-6F	Latest	23 April 2019
6.3	Environmental Statement Appendix 3.3: Highways England (2016) A38 Derby Junctions - Options Assessment: Little Eaton. Options 2A, 2B, X and X1. Report No: 47071319- Latest URS-06-RP-RDN-024	Latest	23 April 2019



Document/Volume Reference	Document Title	Version	Submission/ Published Date
6.3	Environmental Statement Appendix 3.4: Highways England (2017) A38 Derby Junctions - Option 2C Assessment. Report Number: HE514503-ACM-HGN-Z3_JN_J3_ZZ-RP-CH-0001 P01.1 S0	Latest	23 April 2019
6.3	Environmental Statement Appendix 4.1: Scoping Opinion	Latest	23 April 2019
6.3	Environmental Statement Appendix 4.2: Scoping Opinion Response Table (Chapters 1 - 4)	Latest	23 April 2019
6.3	Environmental Statement Appendix 4.3: Transboundary Screening Matrix	Latest	23 April 2019
6.3	Environmental Statement Appendix 4.4: Major Events Screening & Assessment	Latest	23 April 2019
6.3	Environmental Statement Appendix 5.1: Air quality monitoring data	Latest	23 April 2019
6.3	Environmental Statement Appendix 5.2: Air quality methodologies	Latest	23 April 2019
6.3	Environmental Statement Appendix 5.3: Air quality results	Latest	23 April 2019
6.3	Environmental Statement Appendix 6.1: Heritage Impact Assessment (HIA) for Derwent Valley Mills World Heritage Site (WHS)	Latest	23 April 2019
6.3	Environmental Statement Appendix 6.2: Gazetteer of cultural heritage assets	Latest	23 April 2019
6.3	Environmental Statement Appendix 6.3: Plates	Latest	23 April 2019
6.3	Environmental Statement Appendix 7.1: Visual Effects Schedule	Latest	23 April 2019
6.3	Environmental Statement Appendix 7.2: Arboricultural Impact Assessment Report	Superseded	23 April 2019
6.3	Environmental Statement Appendix 7.2(a): Arboricultural Impact Assessment Report	Latest	26 March 2020
6.3	Environmental Statement Appendix 8.1: Summary of ecological surveys and studies to date	Latest	23 April 2019
6.3	Environmental Statement Appendix 8.2: Habitat Regulations Assessment – No Significant Effects Report	Latest	23 April 2019
6.3	Environmental Statement Appendix 8.3(a): Extended Phase 1 Habitat Survey and Preliminary Roost Assessment for Bats – Site 25	Latest	23 April 2019
6.3	Environmental Statement Appendix 8.3(b): Extended Phase 1 Habitat Survey in 2017	Latest	23 April 2019
6.3	Environmental Statement Appendix 8.4(a): Botanical Survey in 2018	Latest	23 April 2019



Document/Volume Reference	Document Title	Version	Submission/ Published Date
6.3	Environmental Statement Appendix 8.4(b): Botanical Survey in 2017 (AECOM)	Latest	23 April 2019
6.3	Environmental Statement Appendix 8.4(c): Botanical Survey in 2015 (AECOM)	Latest	23 April 2019
6.3	Environmental Statement Appendix 8.5(a): River Habitat Survey in 2018 (AECOM)	Latest	23 April 2019
6.3	Environmental Statement Appendix 8.5(b): River Habitat and River Corridor Survey in 2015	Latest	23 April 2019
6.3	Environmental Statement Appendix 8.6(a): Great Crested Newt Surveys in 2017	Latest	23 April 2019
6.3	Environmental Statement Appendix 8.6(b): Great Crested Newt Surveys in 2015	Latest	23 April 2019
6.3	Environmental Statement Appendix 8.7(a): Reptile Surveys in 2018	Latest	23 April 2019
6.3.	Environmental Statement Appendix 8.7(b): Reptile Surveys in 2017	Latest	23 April 2019
6.3	Environmental Statement Appendix 8.7(c): Reptile Surveys in 2015	Latest	23 April 2019
6.3	CONFIDENTIAL Environmental Statement Appendix 8.8(a): Barn Owl Box and Nest Inspection 2018	Latest	23 April 2019
6.3	CONFIDENTIAL Environmental Statement Appendix 8.8(b): Breeding Bird Survey in 2017	Latest	23 April 2019
6.3	CONFIDENTIAL Environmental Statement Appendix 8.8(c): Breeding Bird Survey in 2015	Latest	23 April 2019
6.3	Environmental Statement Appendix 8.8(d): Wintering Bird Survey in 2017/18	Latest	23 April 2019
6.3	Environmental Statement Appendix 8.8(e): Wintering Bird Survey in 2016/2017	Latest	23 April 2019
6.3	Environmental Statement Appendix 8.9(a): Bat Roost Surveys in 2018	Latest	23 April 2019
6.3	Environmental Statement Appendix 8.9(b): Bat Roost Surveys – Buildings and Structures, in 2017	Latest	23 April 2019
6.3	Environmental Statement Appendix 8.9(c): Bat Tree Climbing Survey 2017 Report	Latest	23 April 2019
6.3	Environmental Statement Appendix 8.9(d): Bat Activity Surveys in 2017	Latest	23 April 2019
6.3	Environmental Statement Appendix 8.9(e): Bat Trapping and Radio Tracking Surveys at Markeaton in 2017	Latest	23 April 2019
6.3	Environmental Statement Appendix 8.9(f): Bat Roost and Activity Surveys in 2015 (incl. Bat Trapping Surveys at Little Eaton in 2015)	Latest	23 April 2019



Document/Volume Reference	Document Title	Version	Submission/ Published Date
6.3	CONFIDENTIAL Environmental Statement Appendix 8.10(a): Badger Survey in 2018	Latest	23 April 2019
6.3	CONFIDENTIAL Environmental Statement Appendix 8.10(b): Badger Territory Analysis Survey in 2017	Latest	23 April 2019
6.3	CONFIDENTIAL Environmental Statement Appendix 8.11(a): Water Vole and Otter Survey in 2018	Latest	23 April 2019
6.3	CONFIDENTIAL Environmental Statement Appendix 8.11(b): Water Vole and Otter Survey in 2017	Latest	23 April 2019
6.3	Environmental Statement Appendix 8.12(a): White-clawed Crayfish Survey in 2018	Latest	23 April 2019
6.3	Environmental Statement Appendix 8.12(b): White-clawed Crayfish Survey in 2017	Latest	23 April 2019
6.3	Environmental Statement Appendix 8.12(c): White-clawed Crayfish Survey in 2015	Latest	23 April 2019
6.3	Environmental Statement Appendix 8.13(a): Terrestrial Invertebrate Survey in 2018	Latest	23 April 2019
6.3	Environmental Statement Appendix 8.13(b): Terrestrial Invertebrate Survey in 2015	Latest	23 April 2019
6.3	Environmental Statement Appendix 8.14: Aquatic Macroinvertebrate Survey in 2018	Latest	23 April 2019
6.3	Environmental Statement Appendix 8.15: Fish Survey in 2018 (AECOM)	Latest	23 April 2019
6.3	Environmental Statement Appendix 8.16: Consultation Meeting Minutes	Latest	23 April 2019
6.3	Environmental Statement Appendix 8.17: Details of statutory, non-statutory and non-designated sites located within 2km of the Scheme	Latest	23 April 2019
6.3	Environmental Statement Appendix 8.18: Habitat Descriptions and Target Notes	Latest	23 April 2019
6.3	Environmental Statement Appendix 8.19: Letters of No Impediment from Natural England	Latest	23 April 2019
6.3	Environmental Statement Appendix 8.20: Summary of Biodiversity Effects	Superseded	23 April 2019
6.3	Environmental Statement Appendix 8.20(a): Summary of Biodiversity Effects	Latest	26 March 2020
6.3	Environmental Statement Appendix 9.1: Noise and vibration terminology	Latest	23 April 2019
6.3	Environmental Statement Appendix 9.2: Construction phase noise predictions	Latest	23 April 2019



Document/Volume Reference	Document Title	Version	Submission/ Published Date
6.3	Environmental Statement Appendix 9.3: Noise modelling details	Latest	23 April 2019
6.3	Environmental Statement Appendix 9.4: Noise Monitoring	Latest	23 April 2019
6.3	Environmental Statement Appendix 10.1: Ground Investigation Factual Report	Latest	23 April 2019
6.3	Environmental Statement Appendix 10.2: Monitoring Report (2017 and April 2018)	Latest	23 April 2019
6.3	Environmental Statement Appendix 10.3: A38 Derby Junctions Preliminary Sources Study (2015)	Latest	23 April 2019
6.3	Environmental Statement Appendix 10.4: A38 Derby Junctions Preliminary Sources Study Addendum, Link Road K2 (2016)	Latest	23 April 2019
6.3	Environmental Statement Appendix 12.1: A38 Walking, Cycling and Horse Riding Assessment	Latest	23 April 2019
6.3	Environmental Statement Appendix 12.2: Human Health	Latest	23 April 2019
6.3	Environmental Statement Appendix 13.1: Assessment of Routine Road Runoff and Accidental Spillage Risk (HAWRAT)	Latest	23 April 2019
6.3	Environmental Statement Appendix 13.2A: Kingsway Flood Risk Assessment	Superseded	23 April 2019
6.3	Environmental Statement Appendix 13.2A(a): Kingsway Flood Risk Assessment	Superseded	03 February 2020
6.3	Environmental Statement Appendix 13.2A(a): Kingsway Flood Risk Assessment	Latest	26 March 2020
6.3	Environmental Statement Appendix 13.2B: Markeaton Flood Risk Assessment	Superseded	23 April 2019
6.3	Environmental Statement Appendix 13.2B(a): Markeaton Flood Risk Assessment	Superseded	03 February 2020
6.3	Environmental Statement Appendix 13.2B(a): Markeaton Flood Risk Assessment	Latest	26 March 2020
6.3	Environmental Statement Appendix 13.2C: Little Eaton Flood Risk Assessment	Latest	23 April 2019
6.3	Environmental Statement Appendix 13.3A: Kingsway Junction Water Framework Directive (WFD)	Latest	23 April 2019
6.3	Environmental Statement Appendix 13.3B: Little Eaton Junction Water Framework Directive (WFD)	Latest	23 April 2019
6.3	Environmental Statement Appendix 13.4: Road Drainage Strategy	Latest	23 April 2019
6.3	Statement Appendix 14.1: Climate Resilience Baseline Environmental	Latest	23 April 2019



Document/Volume Reference	Document Title	Version	Submission/ Published Date
6.3	Environmental Statement Appendix 14.2: Climate Impact and Effects	Latest	23 April 2019
6.3	Environmental Statement Appendix 15.1: Cumulative effects: Screening methodology.	Latest	23 April 2019
6.3	Environmental Statement Appendix 15.2: Long list of cumulative developments.	Latest	23 April 2019
6.3	Environmental Statement Appendix 15.3: Shortlist of cumulative developments.	Latest	23 April 2019
6.3	Environmental Statement Appendix 15.4: Cumulative effects assessment.	Latest	23 April 2019
6.4	Environmental Statement Non Technical Summary (NTS)	Latest	23 April 2019
6.5	Scoping Opinion (Planning Inspectorate)	Latest	23 April 2019
6.6	Statutory and Non Statutory Nature Conservation Sites Plans	Latest	23 April 2019
6.7	Statutory and Non Statutory Historic Sites Plans	Latest	23 April 2019
6.8	Equalities Impact Assessment Report	Latest	23 April 2019
6.9	TPO Impact/Removal Plans	Latest	23 April 2019
6.10	European site appropriate assessment report (HRA)	Latest	23 April 2019
6.11	Statutory Nuisance Statement	Latest	23 April 2019
6.12	Outline Environmental Management Plan (OEMP)	Superseded	23 April 2019
6.12(a)	Outline Environmental Management Plan (OEMP)	Superseded	19 December 2019
6.12(b)	Outline Environmental Management Plan (OEMP)	Superseded	03 March 2020
6.12(c)	Outline Environmental Management Plan (OEMP)	Latest	26 March 2020
6.13	River Basin Management Plan Water Bodies	Latest	23 April 2019
Volume 7 – Other Do	ocuments		
7.1	Flood Risk Assessment	Latest	23 April 2019
7.2	Planning Statement/NNNPS Accordance Table	Latest	23 April 2019
7.3	Transport Assessment Report	Superseded	23 April 2019
7.3(a)	Transport Assessment Report	Latest	19 December 2019
7.4	Traffic Management Plan	Superseded	23 April 2019
7.4(a)	Traffic Management Plan	Superseded	10 February 2020



Document/Volume Reference	Document Title	Version	Submission/ Published Date
7.4(b)	Traffic Management Plan	Latest	10 March 2020
Volume 8 – Examina	ation Documents		
8.1	Covering Letter for Deadline 1	Latest	05 November 2019
8.2	Guide to the Application	Superseded	05 November 2019
8.2(a)	Guide to the Application	Superseded	19 November 2019
8.2(b)	Guide to the Application	Superseded	19 December 2019
8.2(c)	Guide to the Application	Superseded	03 February 2020
8.2(d)	Guide to the Application	Superseded	10 February 2020
8.2(e)	Guide to the Application	Superseded	03 March 2020
8.2(f)	Guide to the Application	Superseded	10 March 2020
8.2(g)	Guide to the Application	Superseded	17 March 2020
8.2(h)	Guide to the Application	Latest	26 March 2020
8.3	Response to Relevant Representations	Latest	05 November 2019
8.4	Responses to Examining Authority's Questions on the draft Development Consent Order	Latest	05 November 2019
8.5	Responses to Examining Authority's First Written Questions	Latest	05 November 2019
8.5.1	Appendices to Support Responses to Examining Authority's First Written Questions	Latest	05 November 2019
8.6	<b>DRAFT</b> Statement of Common Ground with Derbyshire County Council	Superseded	05 November 2019
8.6(a)	DRAFT Statement of Common Ground with Derbyshire County Council	Superseded	10 February 2020
8.6(b)	Statement of Common Ground with Derbyshire County Council	Final	03 March 2020
8.7	DRAFT Statement of Common Ground with Derby City Council	Superseded	19 November 2019
8.7(a)	<b>DRAFT</b> Statement of Common Ground with Derby City Council	Latest	10 March 2020

#### Guide to the Application




Document/Volume Reference	Document Title	Version	Submission/ Published Date
8.8	Statement of Common Ground with Erewash Borough Council	Final	05 November 2019
8.9	Statement of Common Ground with Natural England	Final	05 November 2019
8.10	Statement of Common Ground with Derbyshire Wildlife Trust	Final	05 November 2019
8.11	<b>DRAFT</b> Statement of Common Ground with Environment Agency	Superseded	05 November 2019
8.11(a)	<b>DRAFT</b> Statement of Common Ground with Environment Agency	Superseded	03 February 2020
8.11(b)	Statement of Common Ground with Environment Agency	Final	10 February 2020
8.12	Statement of Common Ground with Historic England	Final	05 November 2019
8.13	DRAFT Statement of Common Ground with the Royal School for the Deaf Derby	Superseded	19 December 2019
8.13(a)	Statement of Common Ground with the Royal School for the Deaf Derby	Final	19 December 2019
8.14	DRAFT Statement of Common Ground with Network Rail – Not being progressed, being dealt with through protective provisions.	Superseded	19 November 2019
8.15	DRAFT Statement of Common Ground with McDonald's Restaurants	Latest	10 February 2020
8.16	DRAFT Statement of Common Ground with Euro Garages	WIP	Not Provided
8.17	DRAFT Statement of Common Ground with Sutton Turner Houses	Superseded	03 February 2020
8.17(a)	Statement of Common Ground with Sutton Turner Houses	Final	17 March 2020
8.18	Not used		
8.19	Not used		
8.20	Not used		
8.21	Not used		
8.22	Not used		
8.23	Not used		
8.24	Not used		
8.25	DRAFT Statement of Common Ground with Virgin Media	Superseded	19 November 2019
8.25(a)	Statement of Common Ground with Virgin Media	Final	03 February 2020
8.26	Not used		

Planning Inspectorate Scheme Ref: TR010022 Document Ref: TR010022/APP/8.2(h)



Document/Volume Reference	Document Title	Version	Submission/ Published Date
8.27	DRAFT Statement of Common Ground with Little Eaton Parish Council	Superseded	05 November 2019
8.27	DRAFT Statement of Common Ground with Little Eaton Parish Council	Latest	19 November 2019
8.28	Statement of Common Ground with Breadsall Parish Council	Final	17 March 2020
8.29	<b>DRAFT</b> Statement of Common Ground with Derby Cycling Group and Sustrans	Latest	26 March 2020
8.30	Summary of Oral Submission to ISH on draft DCO 8 October 2019	Latest	05 November 2019
8.31	Schedule of Changes to the draft DCO	Superseded	05 November 2019
8.31(a)	Schedule of Changes to the draft DCO	Superseded	19 November 2019
8.31(b)	Schedule of Changes to the draft DCO	Superseded	19 December 2019
8.31(c)	Schedule of Changes to the draft DCO	Superseded	03 February 2020
8.31(d)	Schedule of Changes to the draft DCO	Superseded	03 March 2020
8.31(e)	Schedule of Changes to the draft DCO	Latest	26 March 2020
8.32	Schedule of Changes to the Book of Reference	Superseded	05 November 2019
8.32(a)	Schedule of Changes to the Book of Reference	Superseded	19 November 2019
8.32(b)	Schedule of Changes to the Book of Reference	Superseded	19 December 2019
8.32(c)	Schedule of Changes to the Book of Reference	Superseded	03 February 2020
8.32(d)	Schedule of Changes to the Book of Reference	Latest	26 March 2020
8.33	Schedule of Updates to the Statement of Reasons	Superseded	05 November 2019
8.33(a)	Schedule of Updates to the Statement of Reasons	Superseded	19 December 2019
8.33(b)	Schedule of Updates to the Statement of Reasons	Superseded	03 February 2020
8.33(c)	Schedule of Updates to the Statement of Reasons	Latest	26 March 2020






Document/Volume Reference	Document Title	Version	Submission/ Published Date
8.34	A comparison of the updated Draft Development Consent Order with the version submitted for the application	Superseded	05 November 2019
8.34(a)	A comparison of the updated Draft Development Consent Order with the version submitted for the application	Superseded	19 November 2019
8.34(b)	A comparison of the updated Draft Development Consent Order with the version submitted for the application	Superseded	19 December 2019
8.34(c)	A comparison of the updated Draft Development Consent Order with the version submitted for the application	Superseded	03 February 2020
8.34(d)	A comparison of the updated Draft Development Consent Order with the version submitted for the application	Superseded	03 March 2020
8.34(e)	A comparison of the updated Draft Development Consent Order with the original version submitted for the application	Superseded	17 March 2020
8.34(f)	A comparison of the updated Draft Development Consent Order with the original version submitted for the application	Latest	26 March 2020
8.35	Covering Letter for Deadline 2	Latest	19 November 2019
8.36	Applicant's Comments on any Additional Information or Submissions Received by Deadline 1	Latest	19 November 2019
8.37	Additional Photomontages	Latest	19 November 2019
8.38	Cross Section of Kingsway Junction Northern Dumbbell	Latest	19 November 2019
8.39	Responses to the Examining Authority's Rule 17 request for information regarding draft Development Consent Order Schedules 5 and 7 (issued 12 Nov 2019)	Latest	19 November 2019
8.40	Schedule of Updates to Annex A of the Statement of Reasons	Latest	19 November 2019
8.41	Covering Letter for Deadline 3	Latest	19 December 2019
8.42	Markeaton Junction Optioneering Summary	Latest	19 December 2019
8.43	Summary of Oral Submission to Compulsory Acquisition Hearing 10 December 2019	Latest	19 December 2019
8.44	Summary of Oral Submission to second ISH 11 December 2019	Latest	19 December 2019



Document/Volume Reference	Document Title	Version	Submission/ Published Date
8.45	Little Eaton Junction Existing & Proposed Rights of Way Plan	Latest	19 December 2019
8.46	OEMP updates schedule	Superseded	19 December 2019
8.46(a)	OEMP updates schedule	Superseded	03 March 2020
8.46(b)	OEMP updates schedule	Latest	26 March 2020
8.47	WHS Photomontages	Latest	19 December 2019
8.48	Additional Air Quality Information Submitted to DCiC	Latest	19 December 2019
8.49	Additional Soil and Groundwater Contamination Information Submitted to the EA	Latest	19 December 2019
8.50	Hedgerows within the Order Limits	Latest	19 December 2019
8.51	Summary of Amendments to Transport Assessment Report	Latest	19 December 2019
8.52	Ashbourne Road Accesses Summary	Superseded	19 December 2019
8.52(a)	Ashbourne Road Accesses Summary	Latest	03 March 2020
8.53	Treatment of Rights over Open Space/Replacement Land	Latest	19 December 2019
8.54	Applicant's Response to ExA's CAH1 Action Points	Latest	19 December 2019
8.55	Applicant's Response to ExA's Questions for ISH2	Latest	19 December 2019
8.56	Covering Letter for Deadline 4	Latest	03 February 2020
8.57	Technical Note on Controlled Waters Quantitative Risk Assessment	Latest	03 February 2020
8.58	Floodplain Compensation Area – Contours Before and After Excavation Works	Latest	03 February 2020
8.59	Technical Note on Markeaton Junction NB Diverge Slip Road – Access to Euro Garages and McDonald's	Latest	03 February 2020
8.60	MOD Safeguarding Letter	Latest	03 February 2020
8.61	Ecological Impact Assessment of Alfreton Road LWS	Latest	03 February 2020
8.62	Responses to Examining Authority's Second Written Questions	Latest	03 February 2020



Document/Volume Reference	Document Title	Version	Submission/ Published Date
8.63	Responses to Submissions Received at Deadline 3	Latest	03 February 2020
8.64	Design - Handover for Operation Process Note	Latest	03 February 2020
8.65	Covering Letter for Deadline 5	Latest	10 February 2020
8.66	Responses to Submissions Received at Deadline 4	Latest	10 February 2020
8.67	Revised Appendix F to the Environmental Statement Appendix 7.2: Arboricultural Impact Assessment Report	Latest	10 February 2020
8.68	Covering Letter for Deadline 6	Latest	03 March 2020
8.69	Summary of Oral Submission to second CAH of 18 February 2020	Latest	03 March 2020
8.70	Summary of Oral Submission to third ISH of 18 February 2020	Latest	03 March 2020
8.71	Summary of Oral Submission to fourth ISH 19 February 2020	Latest	03 March 2020
8.72	Applicant's Responses to ExA's Questions for ISH3	Latest	03 March 2020
8.73	Applicant's Responses to Actions Arising from CAH2	Latest	03 March 2020
8.74	Applicant's Responses to Actions Arising from ISH4	Latest	03 March 2020
8.75	Technical Note on Updated Air Quality Compliance Risk Assessment	Latest	03 March 2020
8.76	Not used		
8.77	Technical Note on Noise Assessment – The Averaging Time (T) and the Duration of Impact	Latest	03 March 2020
8.78	Technical Note on Supreme Court Decision – Samuel Smith (Tadcaster)	Latest	03 March 2020
8.79	Technical Note on Public Open Space Loss and Replacement Land	Latest	03 March 2020
8.80	Technical Note on Human Rights and the Acquisition and Possession of Land for the Scheme	Latest	03 March 2020
8.81	Maintenance and Repair Strategy Statement, PCF Stage 3 version prepared in March 2019	Latest	03 March 2020
8.82	Crown Interests – s135 Consent	Latest	03 March 2020
8.83	Covering Letter for Deadline 7	Latest	10 March 2020





Document/Volume Reference	Document Title	Version	Submission/ Published Date
8.84	Applicant's Responses to Information or Submissions Received by Deadline 6	Latest	10 March 2020
8.85	Technical Note: Veteran Tree Loss T358	Latest	10 March 2020
8.86	Supplement to the Air Quality Compliance Risk Assessment	Latest	10 March 2020
8.87	Covering Letter for Deadline 8	Latest	17 March 2020
8.88	Applicant's Responses to Information or Submissions Received by Deadline 7	Latest	17 March 2020
8.89	Applicant's Comments on the ExA's Schedule of Changes to the dDCO	Latest	17 March 2020
8.90	Covering Letter for Deadline 9	Latest	26 March 2020
8.91	Applicant's Responses to Information or Submissions Received by Deadline 8	Latest	26 March 2020
8.92	Applicant's Responses to the ExA's Further Written Questions	Latest	26 March 2020